

Grafton

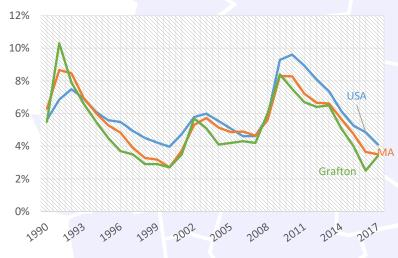
STRENGTH IN NUMBERS: 2018 EDITION

Demographic Data for the 495/MetroWest Region

From Q2 2016 to Q2 2017, the payroll \$250.0 Mil for all places of employment in \$230.0 Mil Grafton was \$ 258,985,000.1 Since our last report the payroll has increased \$210.0 Mil over \$11 million. \$190.0 Mil \$170.0 Mil \$150.0 Mil 2005 2003 2007 2009 2011 2013 2015 2001

Increasing Payroll

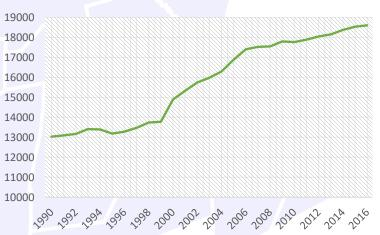
Low Unemployment



Beyond the year to year averages, in February 2018, the unemployment rate in Grafton was 3.5%. This is slightly higher than the state and 495/MetroWest regional unemployment rate, which is 3.35%, but lower than the state unemployment rate of 4.0% and the national unemployment rate of 4.1%.³

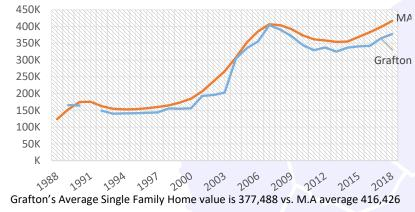
Growing Population

The population of Grafton has been increasing steadily. In 2000, the population of Grafton was 14,894 this increased to 17,765 by 2010, and in 2016, the population of Grafton was estimated to be 18,607.⁵



For more information please see the regional report, Strength In Numbers, and find additional resources on our website at http://www.495partnership.org/

Home Values

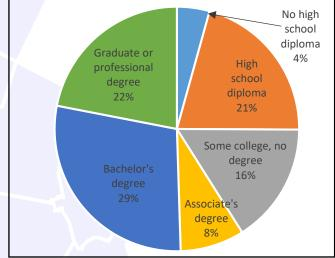


Median Sale Price **Snapshot**

In March 2018, the median single family sales price in Grafton was \$326,750¹. This is slightly lower than the state median sale price which was \$354,000¹, and much higher than the national median which was \$251,500¹.

Highly Educated

Grafton has a highly educated population compared to the state and to the nation with 51% of residents in Grafton having a bachelor's degree or higher. During the same time 41.2% in Massachusetts had a bachelor's degree or higher, while only 30.3% in the U.S had one.



2012-2016 ACS (U.S. Census Bureau)



Expanding Employers

The number of employers in Grafton has been increasing at a steady rate. In 2001, there were 310 employers in the town, this increased to 351 by Q2 2016 and by Q2 2017 this number had increased to 367.³

Mass.gov Municipal Databank http://www.mass.gov/dor/local-officials/municipal-databank-and-local-aid-unit/databank-reports-new.html (Line graph municipal data) 1. The Warren Group https://www.bankerandtradesman.com/real-estate-transactions/town-stats/ 2. Ycharts Average US Home Values https://ycharts.com/indicators/sales_price_of_existing_homes_3. Mass.gov Labor and Workforce Development http://www.mass.gov/lwd/economic-data/ 4. US Census Bureau https://www.census.gov/ 5. UMASS Donahue Institute http://www.donahue.umassp.edu/news-events/institute-news/new-population-estimates-formass-released-interactive-map-available