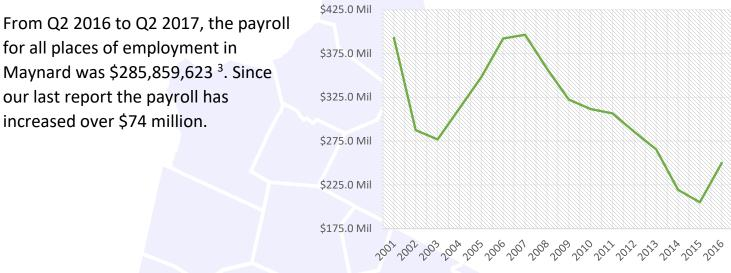


# Maynard

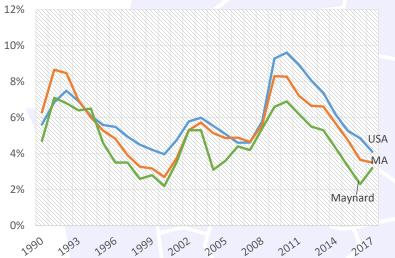
#### **STRENGTH IN NUMBERS: 2018 EDITION**

Demographic Data for the 495/MetroWest Region

# **Increasing Payroll**



#### **Low Unemployment**



Beyond the year to year averages, in February 2018, the unemployment rate in Maynard was 3.6%. This is slightly higher than the 495/MetroWest regional unemployment rate, which is at 3.4%, but much lower than the state and national, which are at 4.0% and 4.1%.<sup>3</sup>

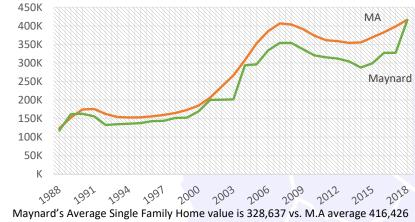
### **Growing Population**

The population of Maynard has been increasing since a dip in the 2010 census. In 2000, the population of Maynard was 10,433 this decreased to 10,106 by 2010. However, in 2016, the population of Maynard was estimated to be 10,655.<sup>5</sup>



For more information please see the regional report, Strength In Numbers, and find additional resources on our website at http://www.495partnership.org/

#### **Rising Home Values**

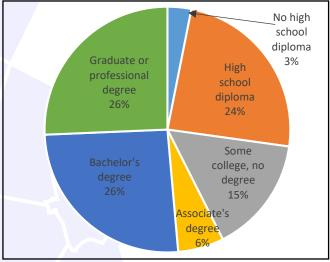


# Median Sale Price **Snapshot**

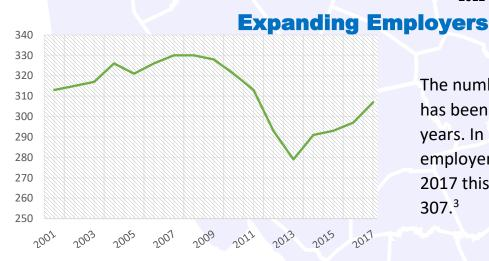
In March 2018, the median single family sales price in Maynard was \$415,000<sup>1</sup>. This is higher than the state median sale price which was \$354,000<sup>1</sup>, and higher than the national median which was \$251,500<sup>1</sup>.

### **Highly Educated**

Maynard has a highly educated population compared to the state and to the nation with 52% of residents having a bachelor's degree or higher. During the same time 41.2% in Massachusetts had a bachelor's degree or higher, while only 30.3% in the U.S. had one.<sup>4</sup>



2012-2016 ACS (U.S. Census Bureau)



# The number of employers in Maynard has been bouncing back in recent years. In 2001, there were 313 employers in the town, and by Q2 2017 this number had decreased to

Mass.gov Municipal Databank http://www.mass.gov/dor/local-officials/municipal-databank-and-local-aid-unit/databank-reports-new.html (Line graph municipal data) 1. The Warren Group https://www.bankerandtradesman.com/real-estate-transactions/town-stats/ 2. Ycharts Average US Home Values https://ycharts.com/indicators/sales\_price\_of\_existing\_homes\_3. Mass.gov Labor and Workforce Development http://www.mass.gov/lwd/economic-data/ 4. US Census Bureau https://www.census.gov/ 5. UMASS Donahue Institute http://www.donahue.umassp.edu/news-events/institute-news/new-population-estimates-formass-released-interactive-map-available

307.3